



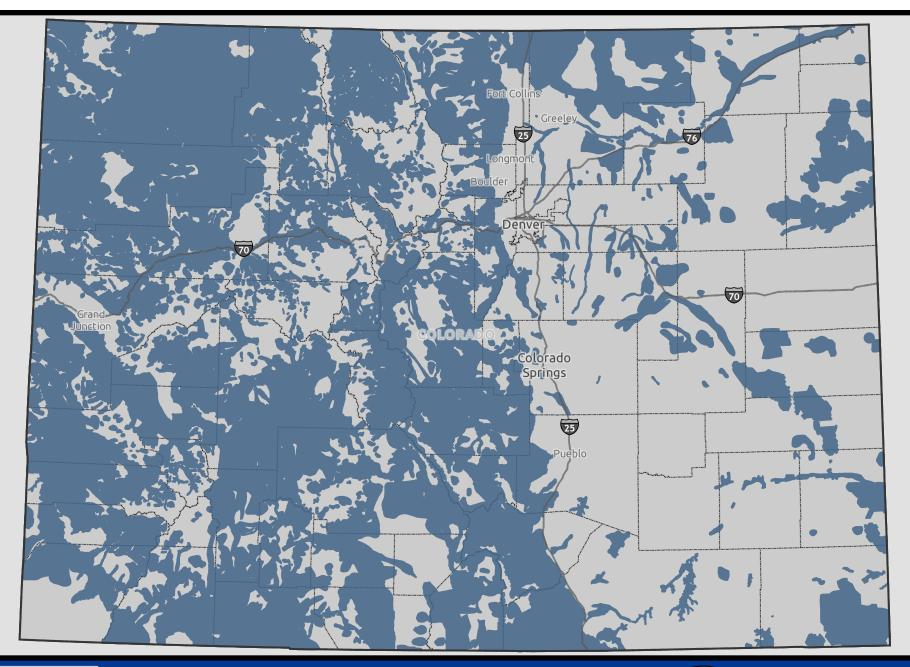
Appendix VII. High Priority Habitat Maps All 1202.c 4/6/2022

GIS Unit

This product is produced and distributed by: Colorado Parks & Wildlife, GIS Section 6060 Broadway Denver, CO 80216.

Information depicted hereon is for reference purposes only and is compiled from best available sources. Reasonable efforts have been made to ensure the accuracy of this map. Colorado Parks & Wildlife expressly disclaims responsibility for damages or liability that may arise from the use of this map.

Note: For an interactive map, please refer to the COGCC GIS Online map tool at: https://cogcc.state.co.us/maps.html#/gisonline; for up to date source maps and data, contact CPW



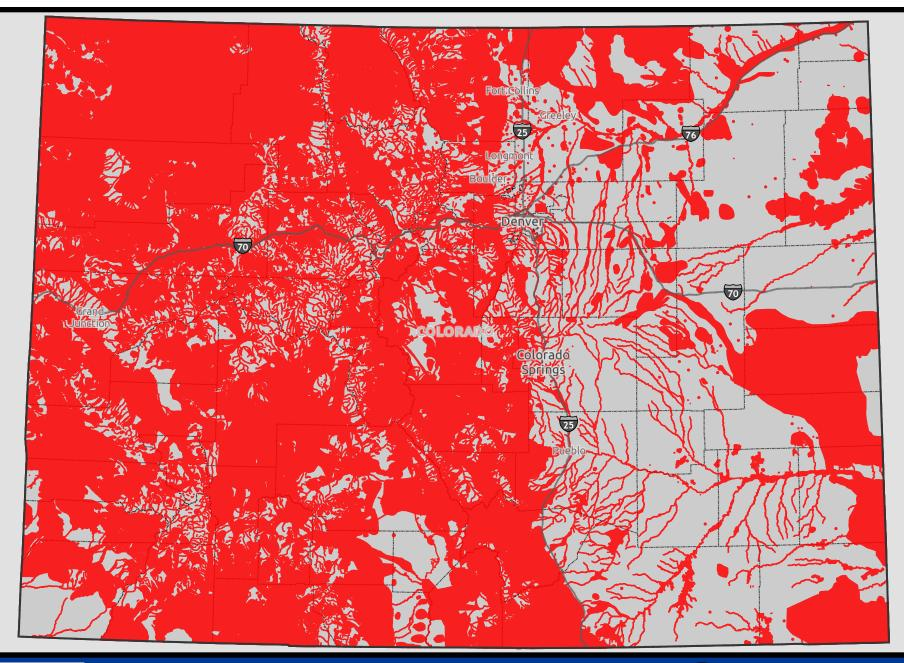


Appendix VII. High Priority Habitat Maps All 1202.d 4/6/2022

Note: For an interactive map, please refer to the COGCC GIS Online map tool at: https://cogcc.state.co.us/maps.html#/gisonline; for up to date source maps and data, contact CPW



This product is produced and distributed by: Colorado Parks & Wildlife, GIS Section 6060 Broadway Denver, CO 80216.



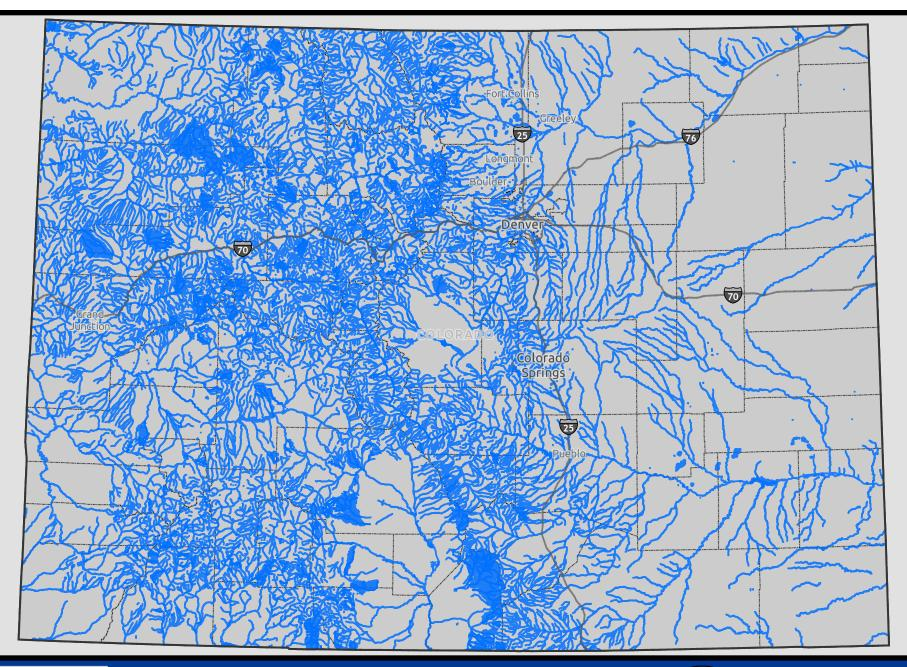


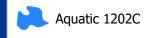
Appendix VII. High Priority Habitat Maps All High Priority Habitats 4/6/2022

Note: For an interactive map, please refer to the COGCC GIS Online map tool at: https://cogcc.state.co.us/maps.html#/gisonline; for up to date source maps and data, contact CPW



This product is produced and distributed by: Colorado Parks & Wildlife, GIS Section 6060 Broadway Denver, CO 80216.



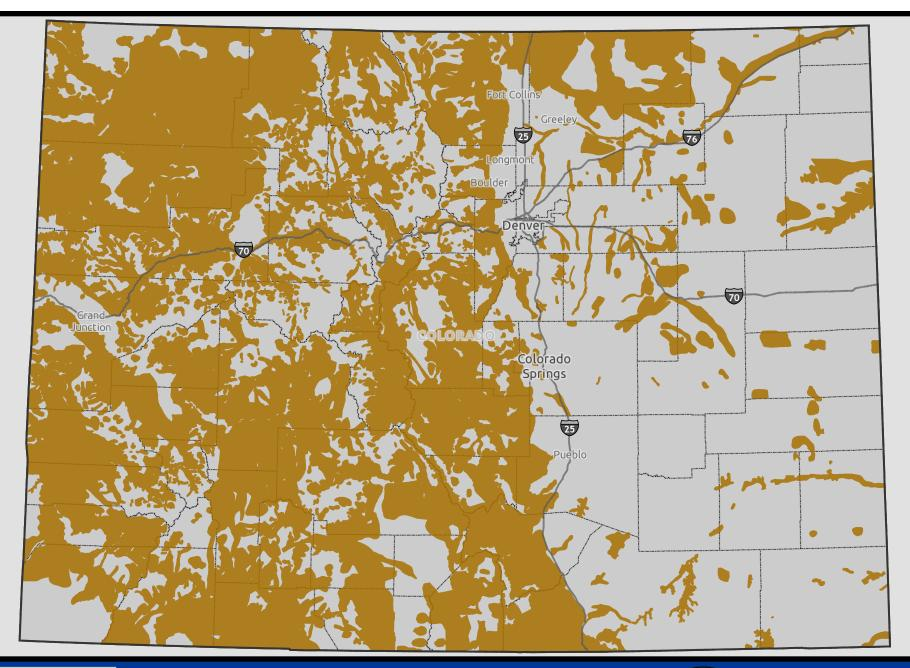


Appendix VII. High Priority Habitat Maps Aquatic 1202.c 4/6/2022

Note: For an interactive map, please refer to the COGCC GIS Online map tool at: https://cogcc.state.co.us/maps.html#/gisonline; for up to date source maps and data, contact CPW



This product is produced and distributed by: Colorado Parks & Wildlife, GIS Section 6060 Broadway Denver, CO 80216.



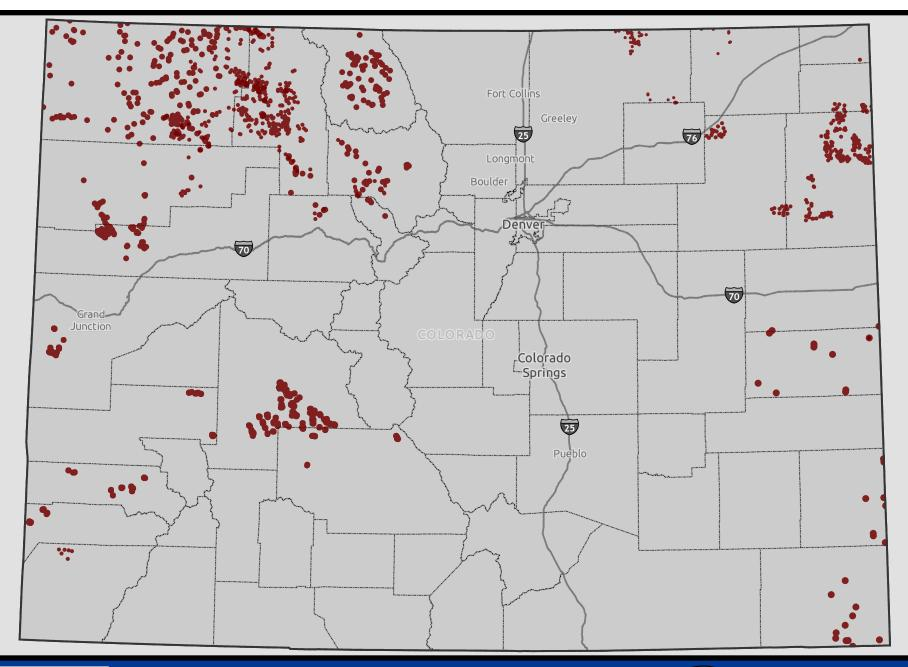


Appendix VII. High Priority Habitat Maps Big Game 1202.d 4/6/2022

Note: For an interactive map, please refer to the COGCC GIS Online map tool at: https://cogcc.state.co.us/maps.html#/gisonline; for up to date source maps and data, contact CPW



This product is produced and distributed by: Colorado Parks & Wildlife, GIS Section 6060 Broadway Denver, CO 80216.



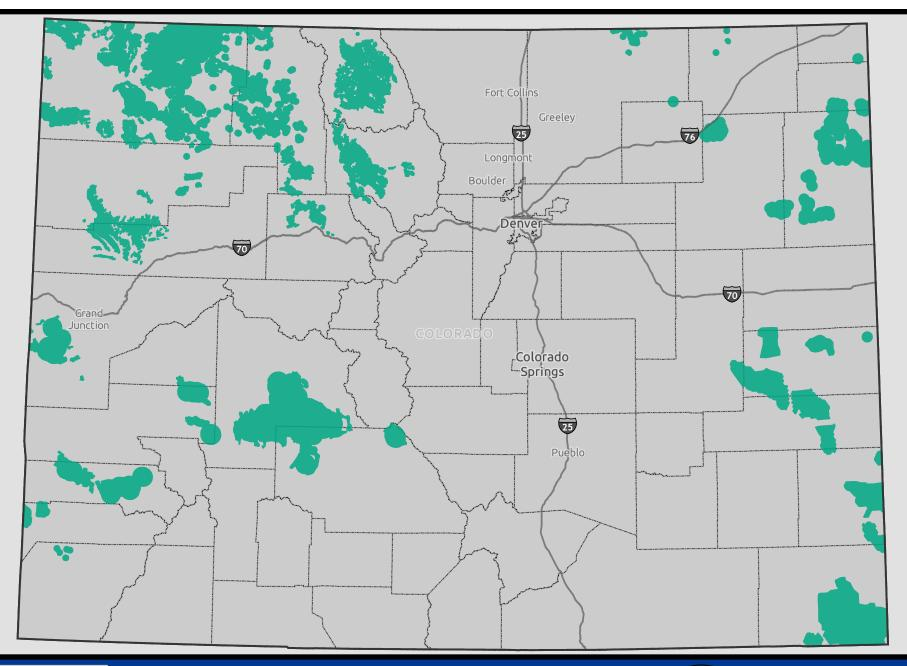


Appendix VII. High Priority Habitat Maps Grouse 1202.c 4/6/2022

Note: For an interactive map, please refer to the COGCC GIS Online map tool at: https://cogcc.state.co.us/maps.html#/gisonline; for up to date source maps and data, contact CPW



This product is produced and distributed by: Colorado Parks & Wildlife, GIS Section 6060 Broadway Denver, CO 80216.



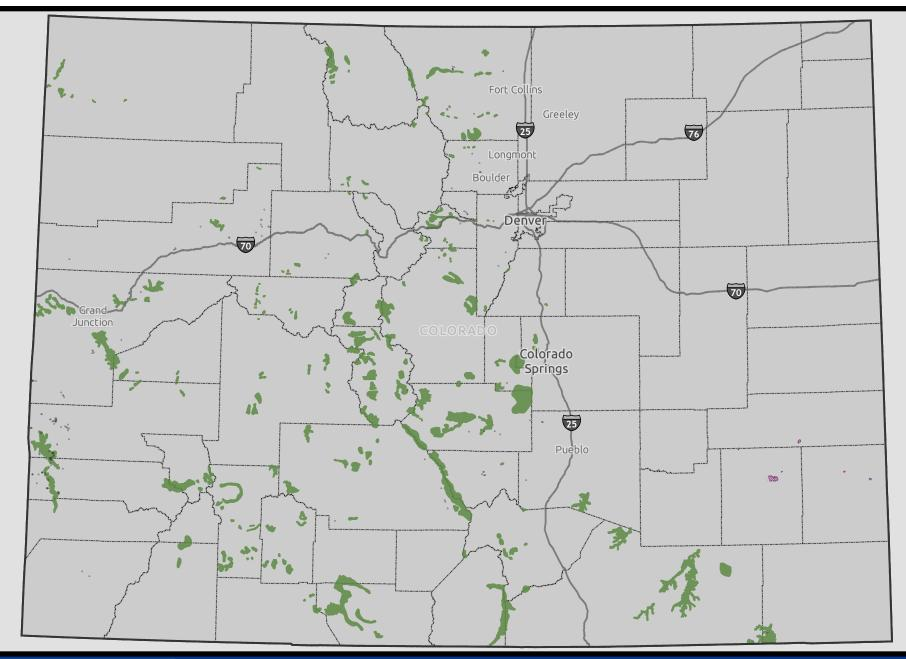


Appendix VII. High Priority Habitat Maps Grouse 1202.d 4/6/2022

Note: For an interactive map, please refer to the COGCC GIS Online map tool at: https://cogcc.state.co.us/maps.html#/gisonline; for up to date source maps and data, contact CPW



This product is produced and distributed by: Colorado Parks & Wildlife, GIS Section 6060 Broadway Denver, CO 80216.





Appendix VII. High Priority Habitat Maps Other Wildlife 1202.c 4/6/2022

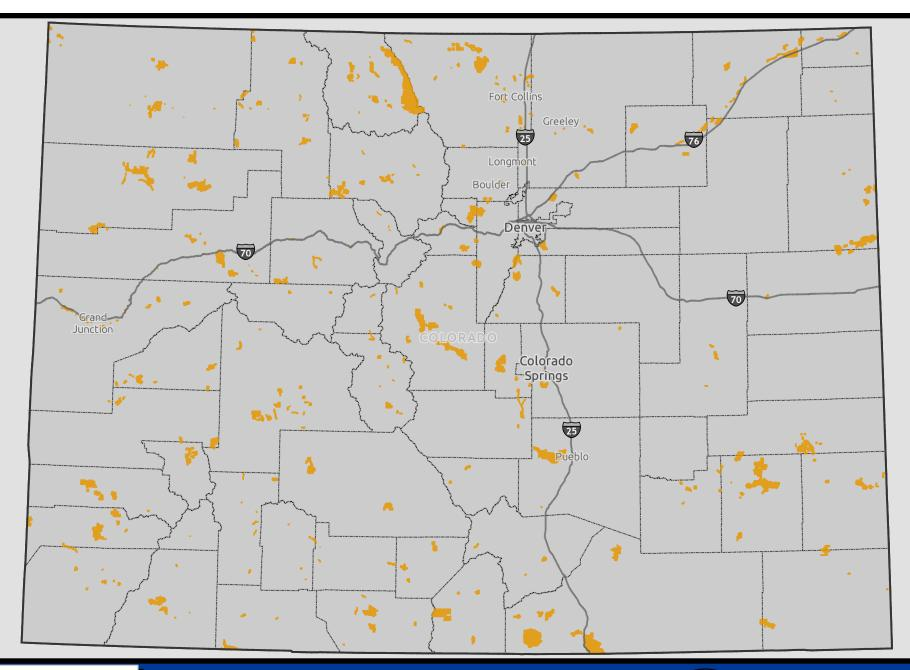
Note: For an interactive map, please refer to the COGCC GIS Online map tool at: https://cogcc.state.co.us/maps.html#/gisonline; for up to date source maps and data, contact CPW



This product is produced and distributed by: Colorado Parks & Wildlife, GIS Section 6060 Broadway Denver, CO 80216.

nformation depicted hereon is for reference purposes only and is compiled from best available sources. Reasonable efforts have been made to ensure the accuracy of this map. Colorado Parks & Wildlife expressly disclaims responsibility for damages or liability that may arise from the use of this map.

The buffer distances as stated in the COGCC Rules are not precisely scaled as symbolized on this statewide map and are provided for representational and reference purposes only.



CPW State Parks & State Wildlife Areas

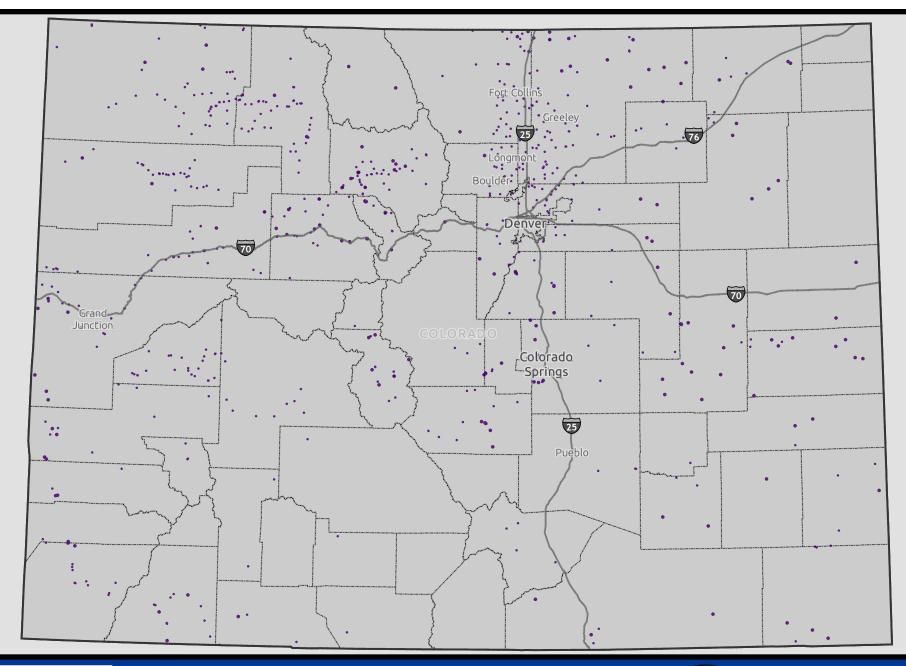
The buffer distances as stated in the COGCC Rules are not precisely scaled as symbolized on this statewide map and are provided for representational and reference purposes only.

Appendix VII. High Priority Habitat Maps CPW Owned Properties 1202.c 4/6/2022

Note: For an interactive map, please refer to the COGCC GIS Online map tool at: https://cogcc.state.co.us/maps.html#/gisonline; for up to date source maps and data, contact CPW



This product is produced and distributed by: Colorado Parks & Wildlife, GIS Section 6060 Broadway Denver, CO 80216.





Appendix VII. High Priority Habitat Maps Raptors 1202.c 4/6/2022

Note: For an interactive map, please refer to the COGCC GIS Online map tool at: https://cogcc.state.co.us/maps.html#/gisonline; for up to date source maps and data, contact CPW



This product is produced and distributed by: Colorado Parks & Wildlife, GIS Section 6060 Broadway Denver, CO 80216.